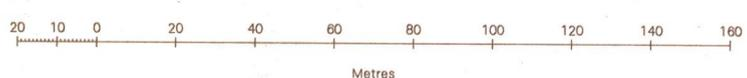



F1616 (1) Surveyed May 1968
 (2) Revision Sep 1989
 Administrative boundaries verified Oct 1989

Made and published by Ordnance Survey, Southampton D © Crown Copyright 1990 F1616
 Reproduction in whole or in part by any means is prohibited without the prior permission of Ordnance Survey

This map is a direct output from the Ordnance Survey topographic database.
 Further information regarding levelling, abbreviations and symbols, the National Grid and the range of services available from the topographic database may be obtained from Ordnance Survey, Romsey Road, Southampton SO9 4DH.

Heights are given in metres above the Newlyn Datum. The representation on this plan of a road, track or path is no evidence of the existence of a right of way.



SD6429NW	SD6429NE	SD6629NW
SD6429SW	SD6429SE	SD6629SW
SD6428NW	SD6428NE	SD6628NW

Surveys of change since the publication of this map may be available from the local Ordnance Survey office or agent



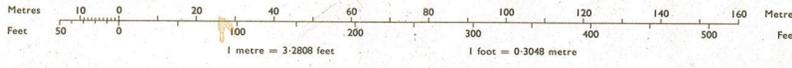
© Crown copyright 1971

CONVERSION SCALE: Metres-Feet

Made and published by the Director General of the Ordnance Survey, Southampton.

COMPILATION DATA

SYMBOLS



ABBREVIATIONS

NATIONAL GRID REFERENCE

The grid lines form part of the National Grid and are at 100 metre intervals. To give a reference defining the position of a point to within 10 metres proceed as follows:—

Table showing grid reference examples for Easting and Northing coordinates.

EXAMPLES OF BOUNDARY MERINGS

Table showing examples of boundary merings for various features like Base of Bank, Centre of Bank, etc.

- List of symbols and their meanings: Antiquity (site of), Change of boundary mering, Culvert, Direction of water flow, Electricity Pylon, etc.

- List of abbreviations: B.H. Beer House, F.Sta. Fire Station, M.P.U. Mail Pick-up, S.Br. Signal Bridge, etc.

