




F15/B

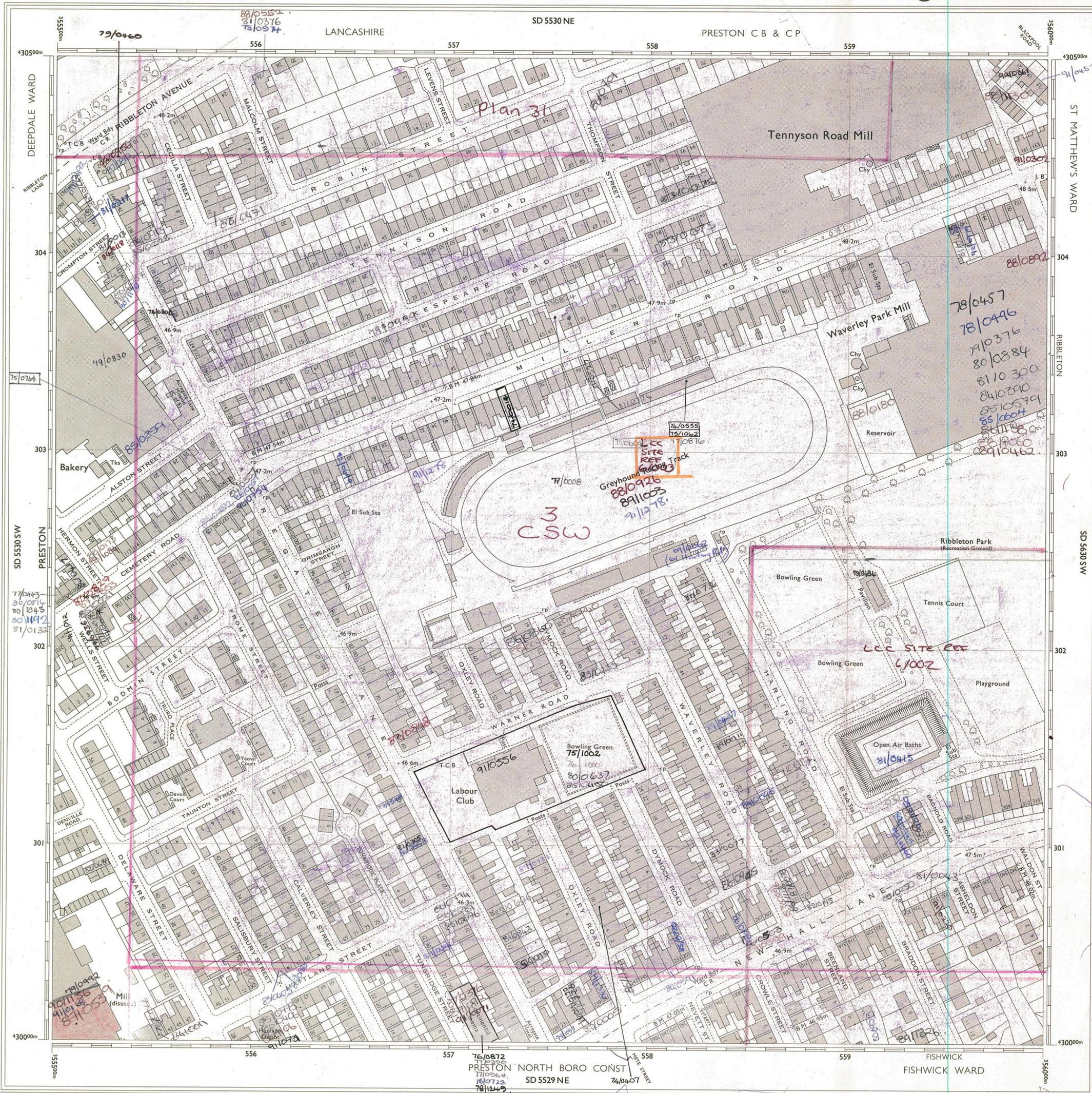
F15/B

Plotted 26 Oct 1995 from Ordnance Survey digital data and incorporating surveyed revision available at this date. © Crown Copyright 1995.  
Reproduction in whole or in part is prohibited without the prior permission of Ordnance Survey.  
Superplan plots are sold subject to Ordnance Survey Terms & Conditions of Sale, available on request.  
Administrative boundaries revised to Feb 1993.



Scale 1:1250

The representation of a road, track or path is no evidence of a right of way.  
Heights given in metres above the Newlyn Datum.  
The alignment of tunnels is approximate.



© Crown copyright 1973

COMPILATION DATA

Levelled ..... 1961
Boundaries ..... Apr 1973
(a) Aug 1958
(b) Mar 1973

SYMBOLS

- Site of antiquity
Change of boundary mearing
Culvert
Direction of water flow
Electricity pylon
Electricity Transmission Line
Triangulation station
Traverse station (permanent)
Bench mark
Surface level
Revision point
Revision point & bench mark coincident

HEIGHTS are given in METRES above the Newlyn Datum.
Bench mark lists, which may contain later levelling information and particulars of bench marks to which no values have been shown, are obtainable from the Director General, Ordnance Survey.
The representation on this plan of a road track or path is no evidence of the existence of a right of way.
The alignment of tunnels where shown is approximate.

ABBREVIATIONS

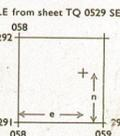
- BH Beer House
BM Bench Mark
BP Boundary Post
BS Boundary Stone
C Crane
CH Club House
Chy Chimney
Cn Capstan
Dn Drinking Fountain
El P Electricity Pillar or Pole
ETL Electricity Transmission Line
FA Fire Alarm
FAP Fire Alarm Pillar
FB Filter Bed or Foot Bridge
FBM Fundamental Bench Mark
FS Flagstaff
F Sta Fire Station
GVC Gas Valve Compound
H Hydrant or Hydraulic
LB Letter Box
LB Sta Lifeboat Station
LC Level Crossing
L.G. Loading Gauge
LH Lighthouse
LTW Lighting Tower
m Metres
MHW Mean High Water
MHS Mean High Water Springs
MLW Mean Low Water
MLWS Mean Low Water Springs
MP Mile or Mooring Post
M.P.U. Mail Pick-up
MS Mile Stone
NT National Trust
NTL Normal Tidal Limit
NTS National Trust for Scotland
P Pillar, Pole or Post
Path (um) Unmade Path
P.C. Public Convenience
P.C.B. Police Call Box
P.H. Public House
P.O. Post Office
P.P. Pump
P.T.P. Police Telephone Pillar
R.H. Road House
rp Revision Point
S Stone
SB Signal Box
S.B. Signal Bridge
S.D. Sundial
S.L. Signal Light
S.P. Signal Post
S.S. Signal Station
T.C.B. Telephone Call Box
T.C.P. Telephone Call Post
T.K. Tank or Track
T.S. Traverse Station
W Well
W.B. Weighbridge
Wid Pp. Wind Pump
W.P. Water Point
W.T. Water Tap



Made and published by the Director General of the Ordnance Survey, Southampton.

NATIONAL GRID REFERENCE

The grid lines form part of the National Grid and are at 100 metre intervals. To give a unique reference defining the position of a point to within 10 metres proceed as follows—
EXAMPLE from sheet TQ 0529 SE
1. Take the two letters preceding the sheet number ..... TQ
2. Take the west edge of the grid square in which the point lies and read the figures opposite this line on the north or south margin ..... 058
Estimate tens of metres from the grid line to the point (distance e) ..... 8
The resulting four figure number is the Easting ..... 0588
3. Take the south edge of the grid square in which the point lies and read the figures opposite this line on the east or west margin ..... 291
Estimate tens of metres from the grid line to the point (distance n) ..... 6
The resulting four figure number is the Northing ..... 2916
4. The full ten metre reference is given by writing first the letters, followed by the Easting and then by the Northing ..... TQ 05882916
For further information see 'An Introduction to the Projection for Ordnance Survey Maps and the National Reference System.'



BOUNDARY MERINGS

- BB Base of Bank
CB Centre of Bank
CC Centre of Covered Stream
CD Centre of Drain, etc.
CR Centre of Road, etc.
CS Centre of Stream, etc.
Def Defaced
EK Edge of Kerb
F.F.W. Face of Fence, Wall
R.H. Root of Hedge
SR Side of River, etc.
TB Top of Bank
TKH Track of Hedge
T.S. Track of Stream
Und Undefined

